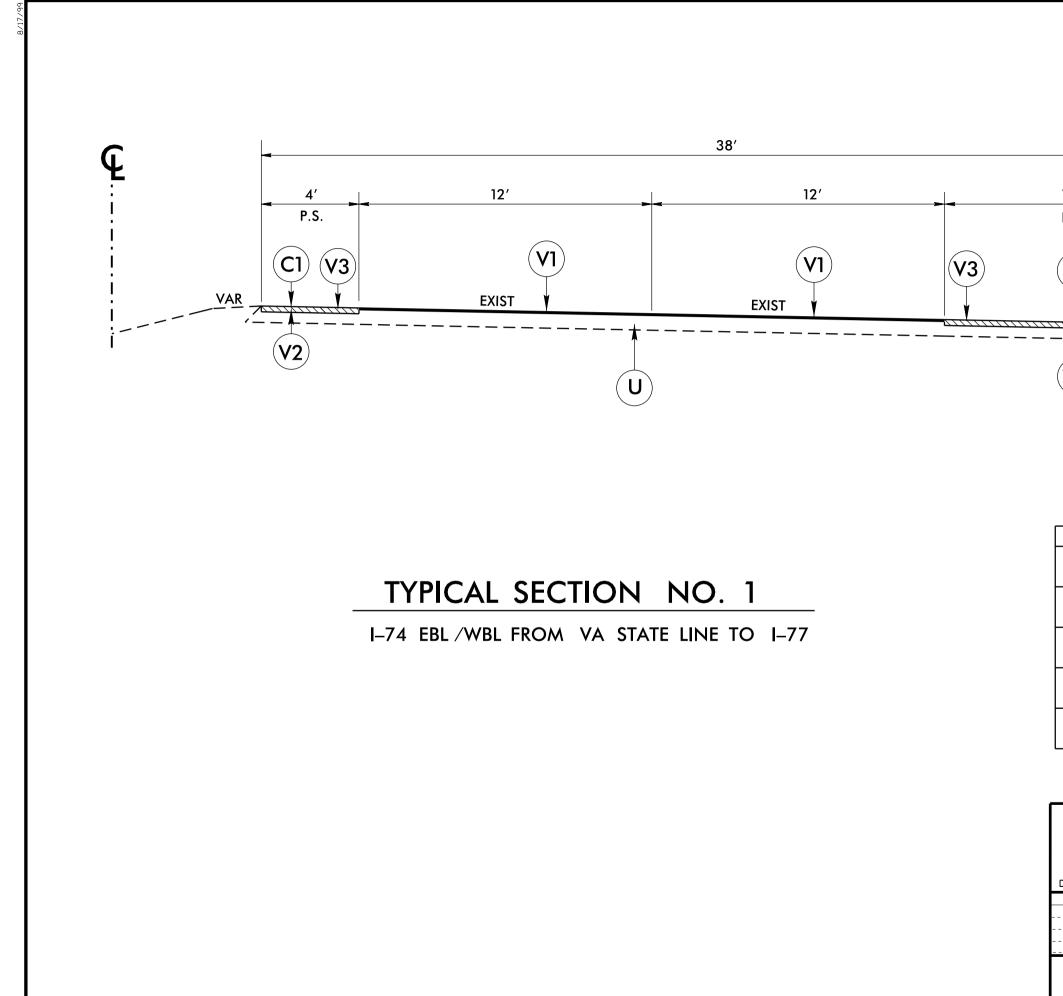


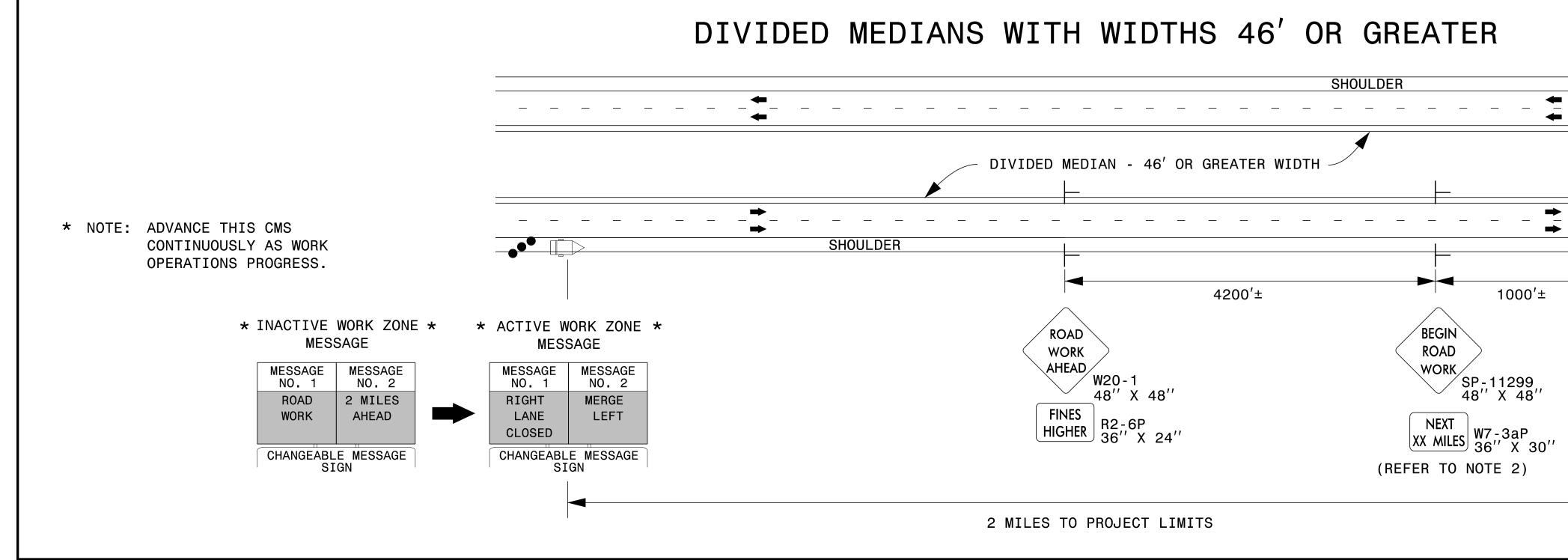
		-5862	SHEET NO.
I	L	J002	
80°40'			
$\begin{array}{c ccccccccccccccccccccccccccccccccccc$			
2452 . ¹³ 2451			
\backslash			
Creel			
Cree C.			
EN			
led ush			
Beech			
D.H 5.58 5.56			
1545 601			
$\frac{1545}{.22}$			
1354 5 1355 39 2			
1354			
$\frac{1}{1}$			
	77	04	0 F 0 N , ⁴ /
I-74 FROM VA STATE LINE TO I-7 EAST AND WEST BOUND LANES IN SURRY COUNTY	1	S DIVISI	DRTW C4401 + 5
DIVISION II REVISIONS	INIT. DATE	* THERE OF	······································
		40	THAT
			DATE: 06/2017
N.C. DEPARTMENT of TRANSPORTATIO	ON		.SHAW .LAWS
DIVISION of HIGHWAYS DIVISION ELEVEN		REVIEWED BY:	



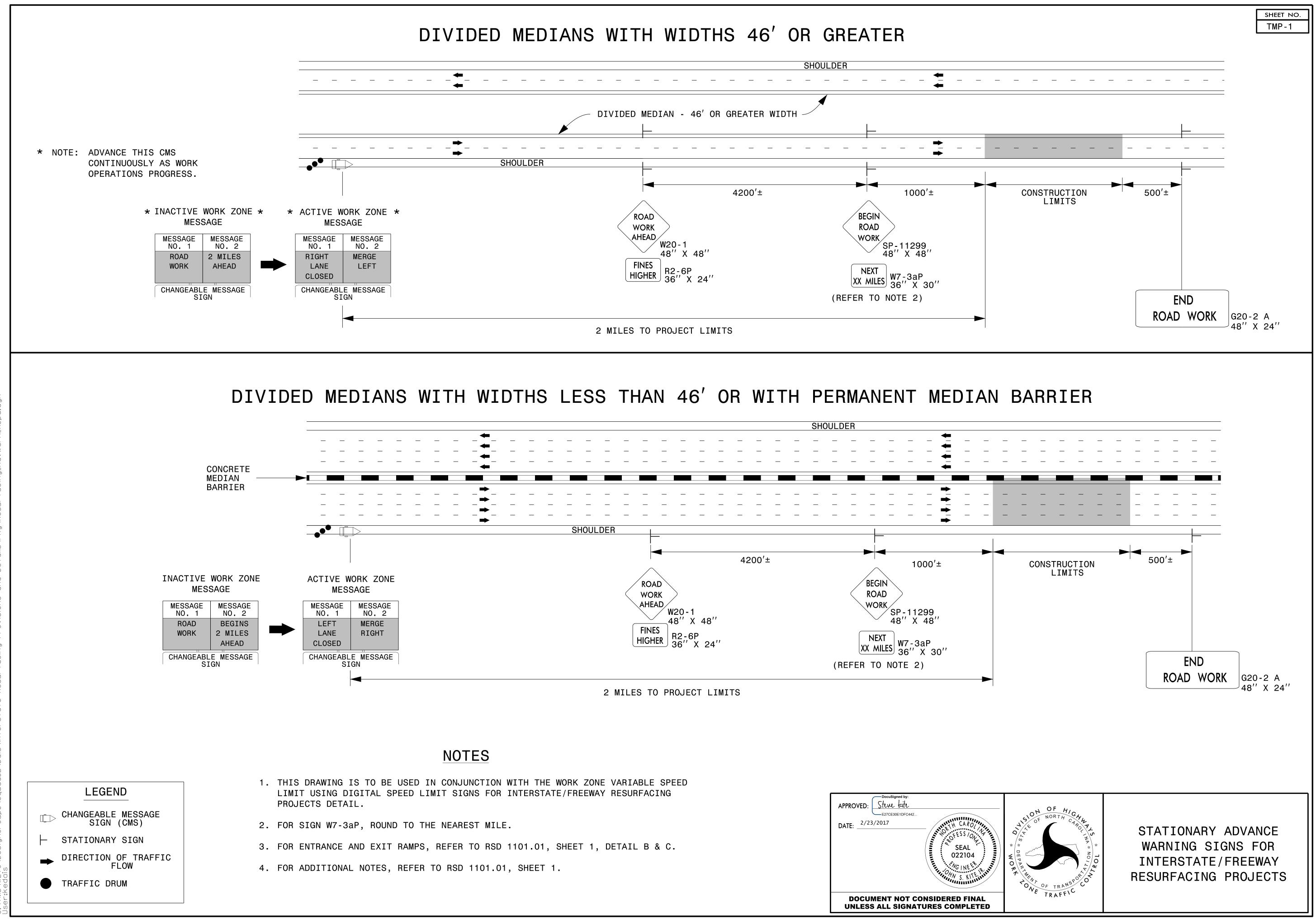
		PROJECT REFERENCE NO.	SHEET NO.
		1-5862	
	1		
10′	_		
P.S.			
CI			
\uparrow			
<u> </u>			
\square			
V2)			
\bigcirc			
	PAVEMENT SC	CHEDULE	
C1	PROP. APPROX. 1 1/2" ASPHALT CONC AT AN AVERAGE RATE OF 168 LBS. PE	CRETE SURFACE COURSE, TYPE R SQ. YD. (MILL AND FILL)	S9.5C,
U	EXISTING PAVEMENT		

-	
V1	DIAMOND GRINDING PCC PAVEMENT
V2	MILLING OF EXISTING ASPHALT PAVEMENT AT DEPTH OF 1 1/2"
V3	MILLED RUMBLE STRIPS

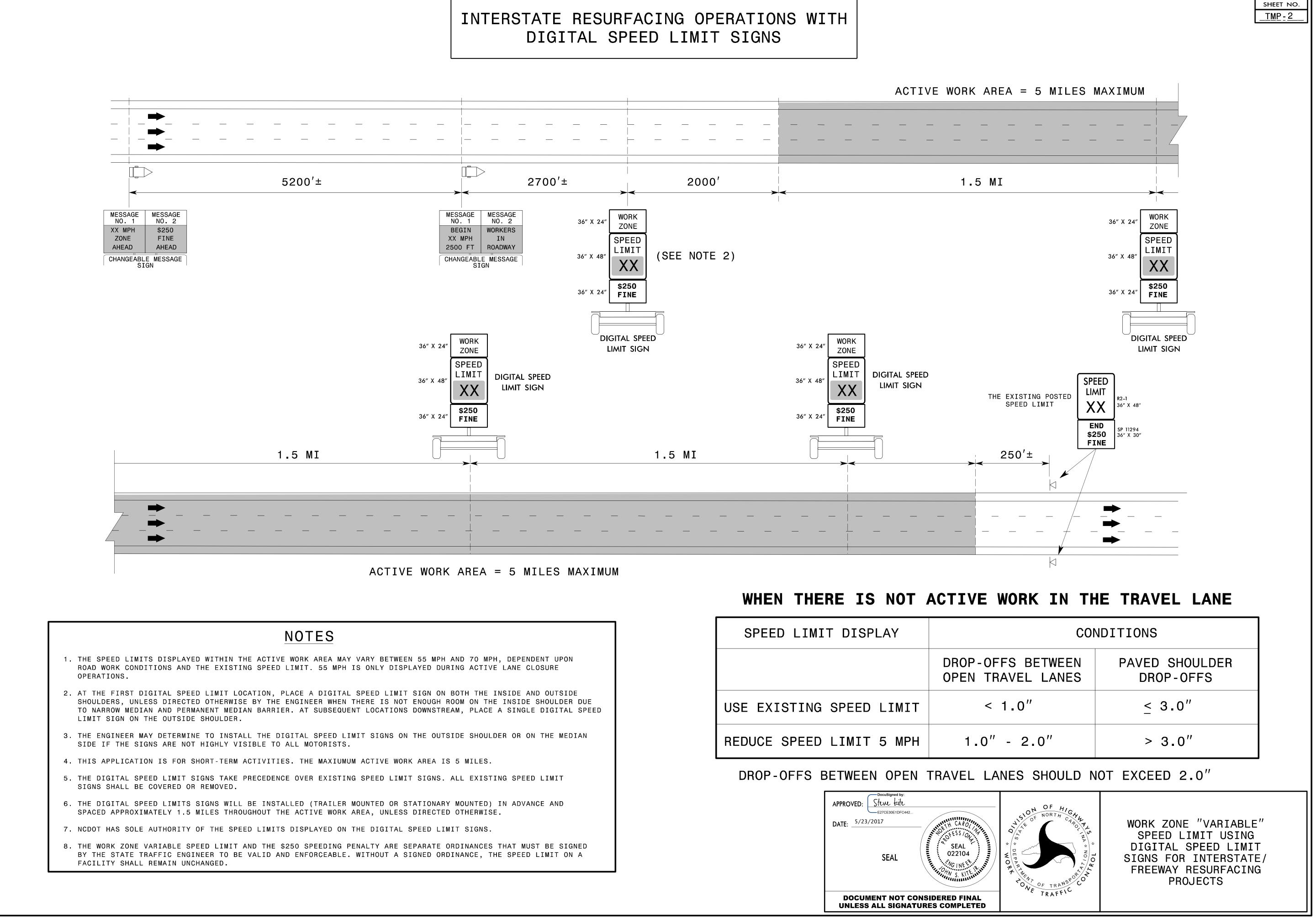
I-5862 I-74 FROM VA STATE LINE TO I-77 EAST AND WEST BOUND LANES IN SURRY COUNTY DIVISION II						
REVISIONS	INIT.	DATE	WAA A ARANT			
					P TRAN	~
			SCALE:	N/A	DATE:	06/2017
N.C. DEPARTMENT of TRANSPORTATION DIVISION of HIGHWAYS DIVISION ELEVEN		PREPARED BY: R.A. SHAW				
		REVIEWED BY: J.L. LAWS				
		REVIEWED BY:				

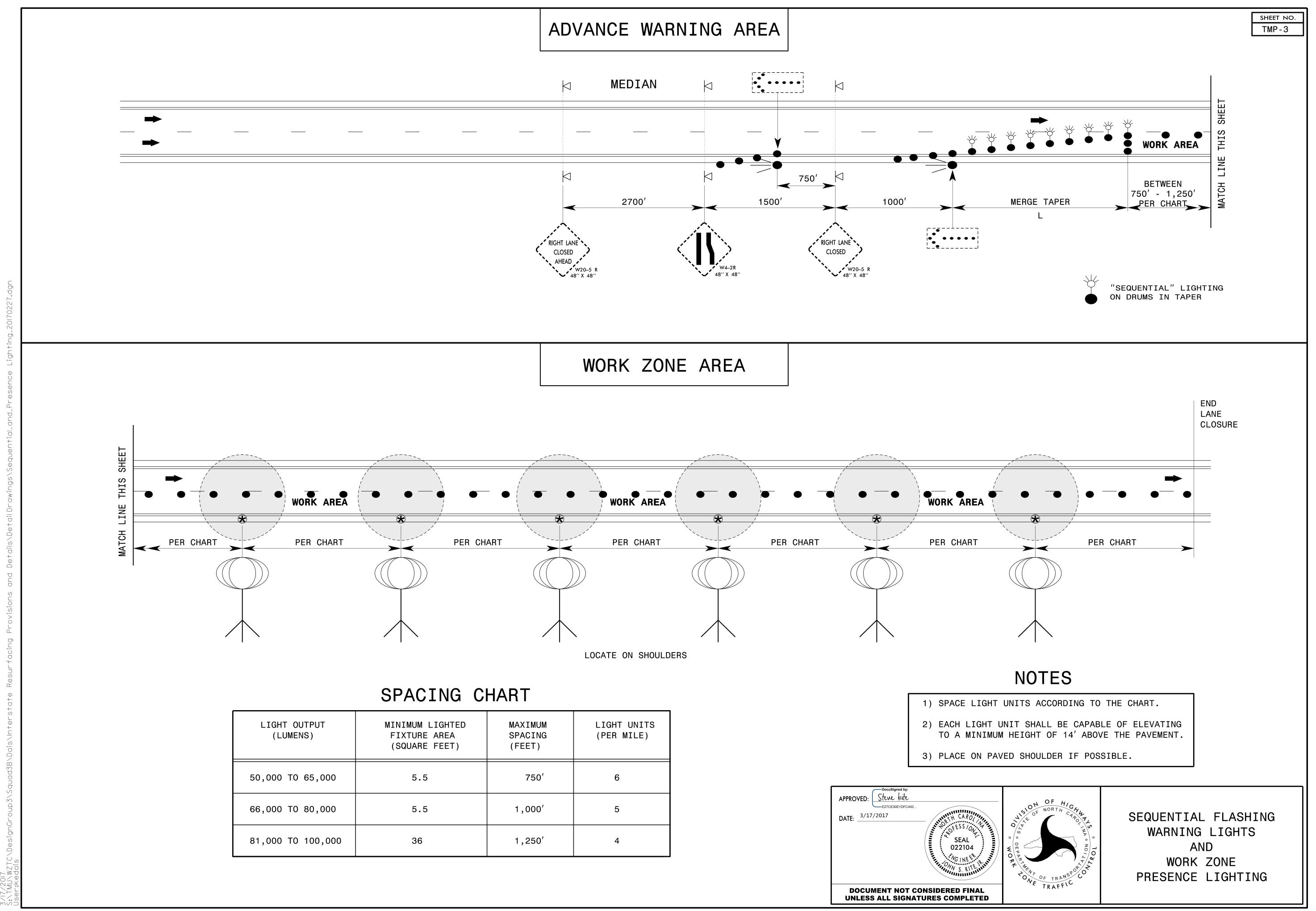






DocuSigned by:
APPROVED: Steve kite
DATE: 2/23/2017
DOCUMENT NOT CONSIDER UNLESS ALL SIGNATURES C





UM LIGHTED URE AREA ARE FEET)	MAXIMUM SPACING (FEET)	LIGHT UNITS (PER MILE)
5.5	750′	6
5.5	1,000′	5
36	1,250′	4

